SHIZUOKA CITY STATISTICS

1 June 2023

Planning Division, City of Shizuoka

<Founding> 1 April 2003

Size Area 1,411.93km (1 Jan 2023)

> East-West 50.62km North-South 83.10km Densely Inhabited Districts: 106.75km² City Planning Area: 234.90km (31 Mar 2022)

Urbanization Promotion Area: 104.81km² (31 Mar 2022)

Shizuoka City Hall

Shizuoka Office: 5-1 Ote-machi, Aoi-ku, Shizuoka City

Long. 138° 22′ 58″ E., Lat. 34° 58′ 32″ N. 6-8 Asahi-cho, Shimizu-ku, Shizuoka City Long. 138° 29′ 23″ E., Lat. 35° 00′ 57″ Shimizu Office:

Ward Offices Aoi Ward: 5-1 Ote-machi, Aoi-ku, Shizuoka City

Suruga Ward: 10-40 Minami Yahata-cho, Suruga-ku, Shizuoka City

Shimizu Ward: 6-8 Asahi-cho, Shimizu-ku, Shizuoka City City Flower: Hollyhock: City Tree: Dogwood: City Bird: Kingfisher Sister Cities Stockton, CA: Omaha, NE: Shelbvville, IN (U.S.A.) Cannes (France); Muroran, Joetsu (Japan)

Friendship Cities Hue (Vietnam), Saku (Japan)

<Climate>

Annual Hours of Sunshine

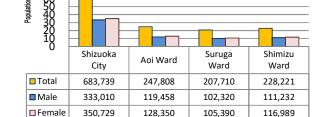
17.7°C/64°F Average Annual Temperature (High 36.3°C/97°F Low -2.2°C/28°F) Annual Precipitation 2,511.0mm Average Annual Humidity 69%

male Population (by Age Group) female 30,000 25,000 25,000 020,000 15,000 5,000 10.7AYES AO.AAYI'S SOSANS 60-6AYIS 80.804°S 30.9AYES 30.344

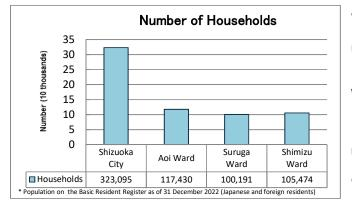
2.304.4h

(2021)

Age (yrs) * Population on the Basic Resident Register as of 31 December 2022 (Japanese and foreign residents) Population (10 thousands) Population 4 4 1



* Population on the Basic Resident Register as of 31 December 2022 (Japanese and foreign residents)



<Population>

Population as per Basic Total: 683,739 (323,095 households)

Residence Register (Japanese and Foreign

Male: 333,010 Female: 350,729 (31 Dec 2022) Residents)

Total: 11,240 (7,017 households) Foreign Resident Population

> Male: 5,339 Female: 5,901 (31 Dec 2022)

Population Dynamics Births: 4,027 Deaths: 9,259 (Natural decrease of 5,232)

Move-ins: 26,470 Move-outs: 26,459

Other population fluctuation: decrease of 119 persons. Social fluctuation: decrease of 108 persons (2022)

Total: 693.389 (297.421 households) 2020 National Census

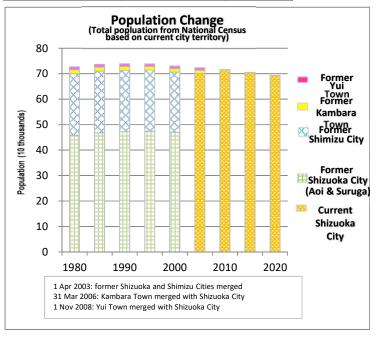
Male: 337.812 Female: 355.577

During the Day: 713,197 At Night: 693,389

Total:693,389 (Including "age unspecified") Population by Age

Age Groups	Population	Percentage
Children (0-14yrs)	78, 274	11.3
Working Age (15-64yrs)	395, 897	57.1
Elderly (65yrs and older)	209, 628	30.2
		"

Working Population	Total: 345,110 (Including "unclassified")		
By Industrial Group	Population	Percentage	
Primary Industries	7,822	2.3	
Secondary Industries	85,079	24.7	
Tertiary Industries	242,189	70.2	



<Industry>

Businesses (Private-run) 35,194 businesses 340,623 workers (2016 Economic Census for Business Activity) Industrial Enterprises 1,302 enterprises 47,845 workers (Businesses with 4 or more Shipment value of manufactured goods: employees) ¥2,120,263,980,000 (2020 Industrial Statistics Survey)

5,113 shops 40,165 workers

Retail Shops

Annual value of merchandise sales:

¥772.678.000.000

22.323 workers Wholesale Shops 2.354 shops

Annual value of merchandise sales:

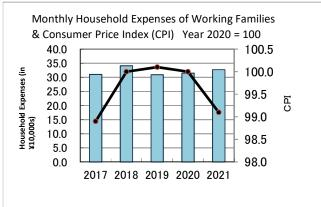
¥2,124,892,000,000

(2021 Economic Census for Business Activity)

5,690 farms Core Farm Workers: 4,638 Farms

(No. of household members primarily working whose main job is independent agricuture) Operating cultivated land: 2,771 ha (2020 Census of Agriculture & Forestry)

<Prices & Consumer Habits>



<Education & Culture>

Universities	5	22,075	students
Junior Colleges	4	1,207	students
Vocational Schools	27	5,602	students
Specialty Schools	7	230	students
High Schools	27	18,802	students
Junior High Schools	57	17,829	students
Elementary Schools	88 (includes branch schools)	32,180	students
Schools for Special Needs Education	7	963	students

(1 May 2022, based on data from university surveys and the Basic School Survey)

<Labor>

Average Number of Work Days 18.3 days/month
Working hours 143.8 hours/month
Salary 346,295 yen/month

(2021 avg. for businesses with 30+ employees) (Shizuoka Pref. Monthly Labor Statistics Survey)

Jobs-to-Applicants Ratio 1.52

(FY2021) Applicants 120,442 (22,582 new)
Offers 183,076 (64,383 new)

⟨Civil Engineering & Construction⟩

Total Road Length 3,283.9km

(1 Apr 2021) 135.5 km national roads, 425.7 km prefectural roads,

2,722.7 km municipal roads

Urban Parks Total: 533 Area: 468.70 ha

(at end of FY2022)

Accredited early childhood care centers (kodomo-en)

combining the functions of 103 10,150 children

kindergarten and nursery

schoo

(1 May 2022, based on Basic School Survey)

Kindergartens (yochien) 31 3,528 children

(1 May 2022, based on Basic School Survey)

Municipal Libraries 12 1,474,654 visitors

(FY2021) 3,927,776 items checked out

Citizens' Learning Centers 39 914,118 visitors

(FY2021, includes branches) 78,800 times used

Municipal Gymnasiums 11 628,989 visitors

(FY2021, excludes school facilities)

⟨Electricity, Gas, Water⟩

Electricity

 (prefecture performance)
 Power generation
 7,469,776
 (1,000kWh)

 (FY2021)
 Demand
 28,438,505
 (1,000kWh)

 City Gas
 Demand
 170,307 households (2021)

Consumption 189,582,782m³

 $\text{Water (waterworks)} \qquad \frac{\text{Population}}{\text{Supplied}} \qquad \qquad 671,855 \text{ persons (at end of FY2022)}$

Consumption 84,853,995m³

<Health>

Medical Facilities 27 hospitals 7,277 beds

571 clinics 235 beds

Doctors, Dentists, 356 dental clinics (at end of FY2022)

Pharmacists, Nurses 1,814 doctors 504 dentists

and Practical Nurses 1,811 pharmacists

7,533 nurses 982 practical nurses

3.507

(at end of 2020)

19 fatalities

<Justice, Police, Fire>

Crimes No. of known crimes 2,907 No. of arrests

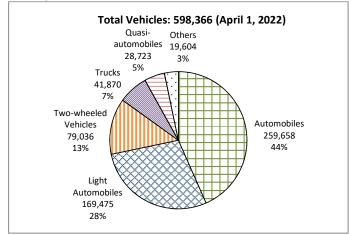
Traffic Accidents

Resulting in Injury or No. of accidents

Death

Fires Fire—related 157 118 houses damaged incidents

<Transportation>



1,376 (2021)

4,213 injured (2021)

9 fatalities 28 injured ¥349,380,000 in damage (2021)

(Finances)

FY2023 General Account Revenue Budget ¥351,700,000,000		FY2023 General Accoun	FY2023 General Account Expenditure Budget ¥351,700,000,000	
Municipal Tax	¥140,400,000,000 (39.9%)	Social Welfare	¥118,160,000,000 (33.6%)	
National Treasury Disbursements	¥65,830,000,000 (18.7%)	Education	¥45,430,000,000 (12.9%)	
Municipal Bonds	¥37,100,000,000 (10.6%)	Civil Engineering	¥44,000,000,000 (12.5%)	
Tax Allocations to Local Governments	¥27,000,000,000 (7.7%)	Public Health	¥40,070,000,000 (11.4%)	
Prefectural Disbursements	¥21,590,000,000 (6.1%)	Public Bonds	¥37,120,000,000 (10.6%)	
Local Consumption Tax Subsidies	¥18,460,000,000 (5.2%)	General Affairs	¥34,560,000,000 (9.8%)	
Usage & Processing Fees	¥8,220,000,000 (2.3%)	Fire & Rescue	¥11,050,000,000 (3.1%)	
Various Revenue	¥7,770,000,000 (2.2%)	Disaster Recovery	¥7,910,000,000 (2.3%)	
Funds Carried Over	¥6,820,000,000 (2.0%)	Commerce & Industry	¥6,860,000,000 (2.0%)	
Diesel Oil Tax Subsidies	¥5,840,000,000 (1.7%)	Other	¥6,520,000,000 (1.8%)	
Other	¥12,690,000,000 (3.6%)			